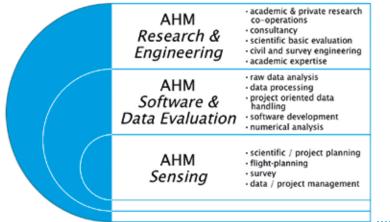
## AHM - AirborneMapping

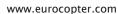
AHM is your cooperation partner for high-level spatial data capturing and analysis. We focused on customer dedicated analysis and development of soft— and hardware solutions, mainly covering the fields of environmental needs and their further processing.

### **Professions**



### **Partners**











www.steinbacher-consult.com





Eidgenössische Technische Hochschule Zürich Swiss Federal Institute of Technology Zurich Vish.origo.ethz.ch







sciviz.cct.lsu.edu

# NO – it's not foresight, we just have a different point of view!

# Project work - HydroMapping

### Sensing:

- · shoreline of Lake Constance (80 km bathymetric survey)
- riverbeds of the rivers Isar, Lech and Wertach (>500 km bathymetric survey)
- combined bathymetric survey and echosounder project river Rhine (hydropower projects)

### Software & Data Evaluation:

- HydroVISH: software for the combined analysis and processing of topographic and bathymetric lidar and multisensor data
- numerical analysis for hydraulic and sediment transport purposes based on hydromapping laserscan data
- · habitat modelling based on hydromapping data

### Research & Engineering:

- automatic hydraulic roughness detection based on point cloud distribution of hydromapping and landmapping data
- comparison of classic hydraulic models to new hydraulic models build up on hydromapping data
- using the technology of hydromapping for turbidity detection

# AirborneHydroMapping OG

Technikerstraße 21a - A-6020 Innsbruck

**(**' +43 (0)512 - 50737800 +43 (0)512 - 50737899

≥ info@ahm.co.at

www.ahm.co.at

AirborneMapping – Spatial concepts for environmental needs!

















HydroMapping - shallow water bathymetry | river Isar, numerical mesh



LandMapping - high resolution airborne and terrestrial laserscans | aerial line, vectorized



NatureMapping – aerial pictures, aerial spectral pictures and airborne laserscan for nature oriented analysis | determination of pointcloud distribution for automatic roughness detection



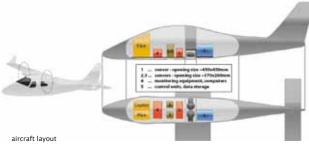
Ice&SnowMapping – laser induced glacier survey to asses carbon contribution, surface detection | Rotmoosferner glacier

# Operating platforms



Tecnam P2006T





- · homebases Innsbruck (LOWI) | Augsburg (EDMA)
- multisensor layout (batymetric/topographic scanner, aerial camera, spectral cameras, IR camera)
- all sensors operated within aircraft or helipod
- most economic and most ecologic survey platform

